

buyer's PROSPECTUS



Land Auction

Hanson County, SD Hanson & Rosedale Townships

Peterson Family, Owners

Brad, Danny & Lenny Peterson

Contact Max Steffes **701.237.9173** 701.212.2849

2000 Main Avenue East, West Fargo, ND 58078
Scott Steffes SD Broker License #4762 Max Steffes SD #16038

SteffesGroup.com

TERMS: 10% down upon signing purchase agreement with balance due at closing in 45 days.

TERMS & CONDITIONS. The Terms and Conditions of Sale are set forth upon this page in this Buyer's Prospectus and the Earnest Money Receipt and Purchase Agreement.

The information set forth is believed to be accurate. However, the owner of the properties and Steffes Group make no warranties or guaranties expressed or implied. Information contained in this document was collected from sources deemed to be reliable and is true and correct to the best of the writer's knowledge. Auctioneers and owners will not be held responsible for advertising discrepancies or inaccuracies.

All announcements on auction day take precedence over previously advertised information.

Prospective buyers are advised to consult with an attorney of their choice with respect to the purchase of any real property including but not limited to, seeking legal advice from their own attorney regarding disclosures and disclaimers set forth below.

SPECIFIC TERMS FOR **ONLINE ONLY AUCTION**

This is an online only auction with no buyer's premium.

Steffes Group along with their employees are seller's agents and are licensed in the state where the property is located. We strongly recommend buyers secure buyer representation, at their expense, in all real estate transactions.

Bid placed within the last 4 minutes of the auction will extend the auction an additional 4 minutes. Bid extensions continue and auction does not end until there are no bids for 4 minutes.

This property sells for cash with no owner financing. Bidders must have financing secured prior to bidding. The sale of this property IS NOT contingent on the bidder securing financing.

The auction begins at 8:00AM and will end at 1:00PM Friday. March 23, 2018.

- All bidders must register with SteffesGroup.com as an online bidder to participate in the auction.
- All bidders must register their name, address and telephone number in order for your bidding number to be approved.
- The successful bidder will be required to sign an Earnest Money Receipt and Purchase Agreement at the close of the real estate auction. A total deposit of 10% of the purchase price will be required. Those funds will be placed in a Real Estate Trust Account as good faith money until closing.
- The contract signing will take place at Steffes Group, 2000 Main Avenue East, West Fargo ND.
- If the winning bidder is unable to come to the Steffes office for signing of the contract, contact Max Steffes 701.237.9173. Arrangements will be made to email or fax a copy of the contract for signature. The buyer would fax the signed copy back to 701.237.0976 or send a scanned copy by email.
- Purchasers who are unable to close because of insufficient funds will be in default and the deposit money will

be forfeited. Balance of the purchase price must be paid in full with cashier's check at closing on or before Tuesday, May 4, 2018.

- Closing will take place at a professional closing company agreeable to both buyer and seller.
- SELLER wil provide owners policy title insurance to BUYER at their expense and will not convey property by Warranty Deed.
- 2017 taxes to be paid by SELLER. 2018 taxes to be paid by BUYER. Subsequent taxes and or special assessments, if any, to be paid by buyer. Real Estate Taxes are subject to reassessment under new owner.
- Closing Agent Fee will be shared equally between Buyer and Seller.
- The auction sale is for registered bidders and their guests. All bidding is open to the public and the property is offered for sale to qualified purchasers without regard to sex, race, color, religion, natural origin or handicap.
- Please note the bidding will not close and property will not be sold until everyone has had the opportunity to make his or her highest and best bid.
- The minimum bid raise will be \$1,000.00
- THE PROPERTY WILL BE SOLD AS IS WITH NO WARRANTIES EXPRESSED OR IMPLIED.
- THE PROPERTY WILL BE **SOLD SUBJECT TO SELLER** CONFIRMATION.

PROPERTY SOLD WITHOUT WARRANTY

All dimensions and descriptions are approximations only based upon the best information available and are subject to possible variation. Sketches may not be drawn to scale and photographs may not depict the current condition of the property. Bidders should inspect the property and review all the pertinent documents and information available, as each bidder is responsible for evaluation of the property and shall not rely upon the Seller, Broker or Auctioneer, their Employees or Agents. The property will be sold

AS IS and without any warranties or representations, expressed or implied.

SUCCESSFUL BIDDER

The successful bidder of the property shall be determined by competitive bidding. Should any dispute arise between bidders, the auctioneer shall have the right to make the final decision either to determine the successful bidder or to re-offer the property that is in dispute. The auction will be recorded and the auctioneer's records shall be conclusive in all respects.

SELLER'S PERFORMANCE

The Seller has agreed to the terms of the sale as published. However, the Broker and Auctioneer make no warranties or guarantees as to the Seller's performance.

AGENCY DISCLOSURE

Steffes Group, Inc. is representing the Seller.

POSSESSION

Possession will be at closing or completion of current crop harvest. whichever is later, unless otherwise agreed to in writing and agreeable by buyer and seller.

MINERAL RIGHTS

All mineral rights, if any, held by Seller will be transferred upon closing. However, the Seller does not warrant the amount or adequacy of the mineral rights.

ENVIRONMENTAL DISCLAIMER

The Seller, Broker and Auctioneers do not warrant with respect to the existence or nonexistence of any pollutants, contaminants or hazardous waste prohibited by federal, state or local law. Buyer is responsible for inspection of the property prior to purchase for conditions including but not limited to water quality, and environmental conditions that may affect the usability or value of the property. No warranties are made as to the existence or nonexistence of water wells on the property, or the condition of . any well.

EASEMENTS AND SURVEY

The property to be sold is subject to any restrictive covenants or easements of record and any results that an accurate survey may show.

BIDDING PROCEDURE

As a buyer you have two objectives to accomplish:

- 1. Purchasing the property.
- 2. Purchasing the property at a price you can afford.

How is this accomplished?

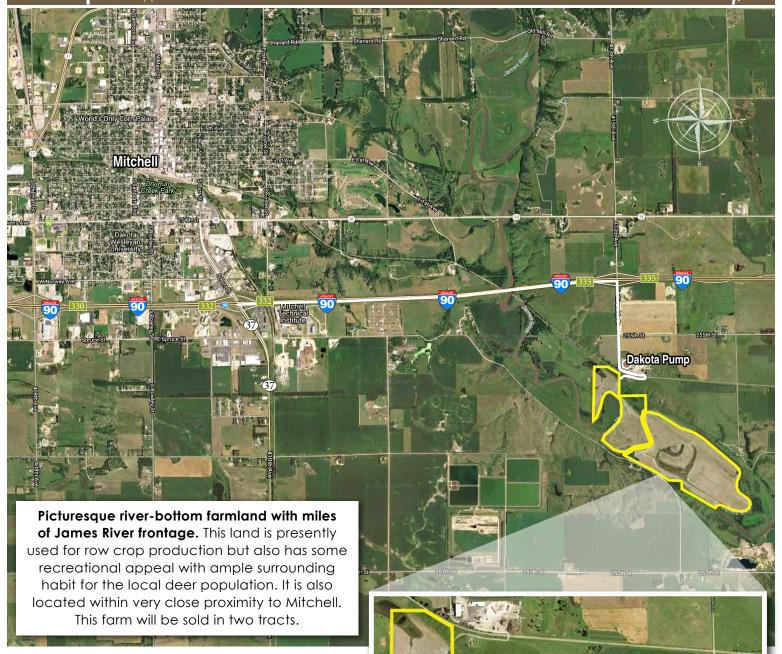
- 1. Estimate comparative value.
- 2. Experienced buyers always decide what to pay before the bidding begins.
- 3. Inspect the property carefully.
- 4. Compare with other properties available in the area.
- 5. Check the selling price of previously sold properties.
- 6. Discuss your buying plans with a lender. Have your financing arrangements made in advance.
- 7. This sale is not subject to financing.

AVOID OVER OR UNDER **BIDDING**

- Always bid on a property toward a price.
- Establish that price before the bidding begins. By doing this you will avoid getting caught up in the auction excitement and pay a price that is too high for the market or one that you cannot afford. It will also make you confident to bid to your established fair market value. Many bidders who do not plan ahead end up with regrets after the auction because they were too nervous or uncertain about their judgment to bid.

THE BIDDING STRATEGY

- Research and know the value of the property.
- Have your financing arranged before the auction.
- Establish your highest and best bid before the bidding begins.
- Make your bids promptly to force other bidders up or out without delay.



Description: TRACT 3 ARBEITERS 1ST ADDN E2 (INCL PT SW4 SEC 32) 31-103-59 & TRACT 2 ARBEITERS 1ST ADDN S2 (THAT PT IN HANSON TWSP) 32-103-59 & TRACT 2 ARBEITERS 1ST ADDN N2 (THAT PT IN ROSEDALE TWSP INCL PT SEC 4) 05-102-59

Total Acres: 426.26+/- / Cropland Acres: 347.55+/-

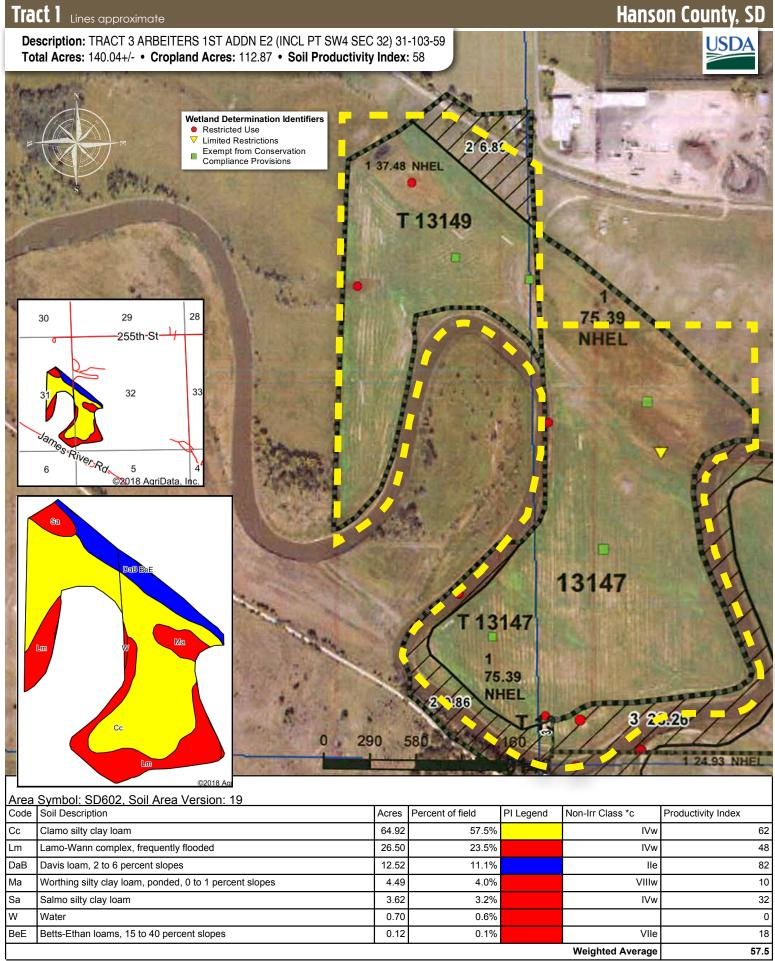
Directions to Hanson County, SD Land

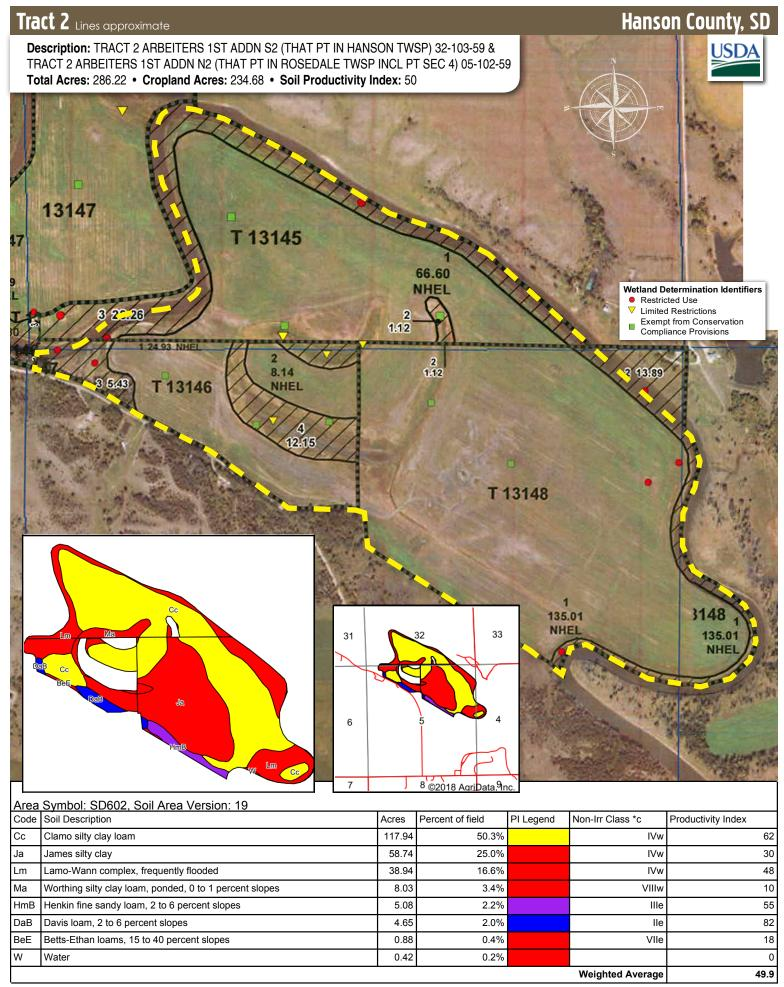
(Hanson & Rosedale Townships) Land Located (2 miles E of Mitchell, SD)

Tract 1: From Exit 335 on I-90 east of Mitchell, SD, south 1 mile on Riverside Dr. (413th Ave.) past Dakota Pump, around the corner and across RR tracks. Proceed westbound on gravel road to dirt trail leading to land.

Tract 2: From Exit 335 on I- 90, south 1/2 mile to 255th St, east 3 miles to 416th Ave, south 2 miles to 257th St., west 2-1/4 miles to James River Rd., north 3/4 miles to land.

ines approximate





SOUTH DAKOTA BEADLE

Form: FSA-156EZ

USDA United St

United States Department of Agriculture Farm Service Agency

FARM: 8885

Prepared: Feb 22, 2018

Crop Year: 2018

Tract 13122 Continued

Wheat	3.35	0.00	0	64
Corn	61.92	0.00	.0	168
Soybeans	56.52	0.00	0	46

Abbreviated 156 Farm Record

TOTAL 121.79 0.00

NOTES

Tract Number : 13145

Description : E SW 32(S RIV) & SE 32(S RIV) 103 59

BIA Unit Range Number :

HEL Status : NHEL: No agricultural commodity planted on undetermined fields

Wetland Status : Wetland determinations not complete

WL Violations : None

Owners : MR LENNY PETERSON, MR DANNY PETERSON, MR BRAD PETERSON

Other Producers : MITCHELL ERIC PETERSON

			Tract Land D	ata			
Farm Land	Cropland	DCP Cropland	WBP	WRP	CRP	GRP	Sugarcane
95.98	66.60	66.60	0.00	0.00	0.00	0.00	0.00
State Conservation	Other Conservation	Effective DCP Cropland	Double Cropped	MPL	EWP	DCP Ag. Related Activity	
0.00	0.00	66.60	0.00	0.00	0.00	(0.00

DCP Crop Data										
Crop Name	Base Acres	CCC-505 CRP Reduction Acres	CTAP Yield	PLC Yield						
Wheat	1.47	0.00	0	64						
Corn	27.12	0.00	0	168						
Soybeans	24.75	0.00	0	46						

TOTAL 53.34 0.00

NOTES

Tract Number : 13146

Description : NW 5(N OF ROAD) 102 59

BIA Unit Range Number:

HEL Status : NHEL: No agricultural commodity planted on undetermined fields

Wetland Status : Wetland determinations not complete

WL Violations : None

Owners : MR BRAD PETERSON, MR LENNY PETERSON, MR DANNY PETERSON

Other Producers : MITCHELL ERIC PETERSON

			Tract Land D	ata			
Farm Land	Cropland	DCP Cropland	WBP	WRP	CRP	GRP	Sugarcane
50.65	33.07	33.07	0.00	0.00	0.00	0.00	0.00

SOUTH DAKOTA

BEADLE

Form: FSA-156EZ



Abbreviated 156 Farm Record

FARM: 8885

Prepared: Feb 22, 2018

Crop Year: 2018

Tract 13146 Continued ...

State Conservation	Other Conservation	Effective DCP Cropland	Double Cropped	MPL	EWP	DCP Ag. Related Activity
0.00	0.00	33.07	0.00	0.00	0.00	0.00

DCP Crop Data										
Crop Name	Base Acres	CCC-505 CRP Reduction Acres	CTAP Yield	PLC Yield						
Wheat	0.73	0.00	0	64						
Corn	13.42	0.00	0	168						
Soybeans	12.25	0.00	0	46						

TOTAL 26.40 0.00

NOTES

Tract Number : 13147

Description : WW 32(S OF RR & N OF RIV) 103 59

BIA Unit Range Number :

HEL Status : NHEL: No agricultural commodity planted on undetermined fields

Wetland Status : Wetland determinations not complete

WL Violations : None

Owners : MR LENNY PETERSON, MR BRAD PETERSON, MR DANNY PETERSON

Other Producers : MITCHELL ERIC PETERSON

			Tract Land Da	ta			
Farm Land	Cropland	DCP Cropland	WBP	WRP	CRP	GRP	Sugarcane
85.25	75.39	75.39	0.00	0.00	0.00	0.00	0.00
State Conservation	Other Conservation	Effective DCP Cropland	Double Cropped	MPL	EWP	DCP Ag. Related Activity	
0.00	0.00	75.39	0.00	0.00	0.00	(0.00

DCP Crop Data										
Crop Name	Base Acres CC Redu		CTAP Yield	PLC Yield						
Wheat	1.66	0.00	0	64						
Corn	30.75	0.00	0	168						
Soybeans	28.07	0.00	0	46						

TOTAL 60.48 0.00

NOTES

Tract Number : 13148

Description : NE 5 & 6.5 AC IN NW 4 102 59(LOTS)

BIA Unit Range Number :

HEL Status : NHEL: No agricultural commodity planted on undetermined fields

Wetland Status : Wetland determinations not complete

WL Violations : None

Owners : MR LENNY PETERSON, MR BRAD PETERSON, MR DANNY PETERSON

SOUTH DAKOTA BEADLE

Form: FSA-156EZ



FARM: 8885 Prepared: Feb 22

Prepared: Feb 22, 2018

Crop Year: 2018

Abbreviated 156 Farm Record

Tract 13148 Continued ...

Other Producers : MITCHELL ERIC PETERSON

			Tract Land Dat	a			
Farm Land	Cropland	DCP Cropland	WBP	WRP	CRP	GRP	Sugarcane
148.90	135.01	135.01	0.00	0.00	0.00	0.00	0.00
State Conservation	Other Conservation	Effective DCP Cropland	Double Cropped	MPL	EWP	DCP Ag. Related Activity	
0.00	0.00	135.01	0.00	0.00	0.00	(0.00

DCP Crop Data									
Crop Name	Base Acres	CCC-505 CRP Reduction Acres	CTAP Yield	PLC Yield					
Wheat	2.98	0.00	0	64					
Corn	55.07	0.00	0	168					
Soybeans	50.27	0.00	0	46					

TOTAL 108.32 0.00

NOTES

Tract Number : 13149

Description : SE NE 31 103 59 & NE SE 31 103 59(N OF RIV)

BIA Unit Range Number:

HEL Status : NHEL: No agricultural commodity planted on undetermined fields

Wetland Status : Wetland determinations not complete

WL Violations : None

Owners : MR LENNY PETERSON, MR DANNY PETERSON, MR BRAD PETERSON

Other Producers : MITCHELL ERIC PETERSON

			Tract Land Da	ta			
Farm Land	Cropland	DCP Cropland	WBP	WRP	CRP	GRP	Sugarcane
44.37	37.48	37.48	0.00	0.00	0.00	0.00	0.00
State Conservation	Other Conservation	Effective DCP Cropland	Double Cropped	MPL	EWP	DCP Ag. Related Activity	
0.00	0.00	37.48	0.00	0.00	0.00	(0.00

DCP Crop Data						
Crop Name	Base Acres	CCC-505 CRP Reduction Acres	CTAP Yield	PLC Yield		
Wheat	0.82	0.00	0	64		
Corn	15.23	0.00	0	168		
Soybeans	13.91	0.00	0	46		

TOTAL 29.96 0.00

NOTES

-- HANSON COUNTY TREASURER -----**REAL ESTATE TAX NOTICE**

2017-2097

Taxpayer: PETERSON ETAL, DANNY;

19111 MAPLE AV

HITCHCOCK SD 57348-0000

USA

Second: BRAD, LENNY; TIC

RECORD#: 2436

Sch: 17-2 031 103 HANSON TOWNSHIP

TRACT 3 ARBEITERS 1ST ADDN E2 INCL PT SW4 SEC 32 3

59

Acres: 140.04

Prop

1-103-59

Add #:

	Valuation ———		Total 7	axes			TAX AMOUNT
Ag:	119,085	Ag:	1,153.32	Misc:	.00	1st:	576.66
00:	0	00:	0.00			2nd:	576.66
NA:	0	NA:	0.00			Total:	1,153.32

HANSON COUNTY TREASURER ---REAL ESTATE TAX NOTICE

Prop

2017-2098

Taxpayer: PETERSON ETAL, DANNY;

19111 MAPLE AV

HITCHCOCK SD 57348-0000

032 103

USA

Second: BRAD, LENNY; TIC

Sch: 17-2

RECORD#: 2455

HANSON TOWNSHIP

TRACT 2 ARBEITERS 1ST ADDN S2 (THAT PT IN HANSON T

59

Acres: 90.92

WSP) 32-103-59

Add #:

	Valuation		Total 1	axes			TAX AMOUNT ——
Ag:	65,114	Ag:	630.64	Misc:	.00	1st:	315.32
00:	0	00:	0.00			2nd:	315.32
NA:	0	NA:	0.00			Total:	630 64

HANSON COUNTY TREASURER --**REAL ESTATE TAX NOTICE**

2017-2096

Taxpayer: PETERSON ETAL, DANNY;

19111 MAPLE AV HITCHCOCK SD 57348-0000 USA

Second: BRAD; LENNY; TIC

Sch: 17-2

RECORD#: 1946

005 102 ROSEDALE TOWNSHIP

TRACT 2 ARBEITERS 1ST ADDN N2 (THAT PT IN ROSEDALE

59

Acres: 195,30

TWSP INCL PT SEC 4) 05-102-59

Add #: 0

	Valuation ———		Total 7	Tavee			
Ag:	156,145	Ag:	1,453.24	Misc:	.00	1st:	TAX AMOUNT ——
00:	0	00:	0.00		.00	2nd:	726.62 726.62
NA:	0	NA:	0.00			Total	4.450.04
						Total:	1,453.24

Prop









EARNEST MONEY RECEIPT & PURCHASE AGREEMENT



SteffesGroup.com

EARNEST MONEY RECEIPT AND PURCHASE AGREEMENT

				Date:
		the sum of y Auction and described as follows:	in the form of	as earnest money
This property the und	lersigned has this day sold to the B	UYER for the sum of·····		
Earnest money herein	nafter receipted for······			\$
1. Said deposit to be p BUYER acknowledges agrees to close as pro approximating SELLE	placed in the Steffes Group, Inc. Trusted in the Steffes Group, Inc. Trusted in the subject ovided herein and therein. BUYER as R'S damages upon BUYERS bread in the above referenced documents	ist Account until closing, BUYERS defau t to Terms and Conditions of this contra cknowledges and agrees that the amou h; that SELLER'S actual damages upon	It, or otherwise as agreed in writing by B ct, subject to the Terms and Conditions on tof deposit is reasonable; that the partie BUYER'S breach may be difficult or impoliquidated damages; and that such forfei	UYER and SELLER. By this deposit of the Buyer's Prospectus, and have endeavored to fix a deposit ssible to ascertain; that failure
2. Prior to closing SEI	LLER at SELLER'S expense shall fu	rnish BUYER an abstract updated to a c	urrent date showing good and marketablements and public roads shall not be dee	e title. Zoning ordinances, building med encumbrances or defects.
SELLER, then said ea sale is approved by th oromptly as above se Payment shall not cor	rnest money shall be refunded and ne SELLER and the SELLER'S title i it forth, then the SELLER shall be pa nstitute an election of remedies or p	all rights of the BUYER terminated, excess marketable and the buyer for any reas aid the earnest money so held in escrow	days after notice containing a written sta ept that BUYER may waive defects and el on fails, neglects, or refuses to complete as liquidated damages for such failure to and all other remedies against BUYER, i	ect to purchase. However, if said purchase, and to make payment consummate the purchase.
	R nor SELLER'S AGENT make any rainst the property subsequent to the		oncerning the amount of real estate taxes	or special assessments, which
BUYER agrees to pay		state taxes and installments and special	stallment of special assessments due an assessments due and payable in Non-Homestead. SELLER agrees to pay	SELLER warrants
	S:			
7. The property is to b reservations and rest		deed, free and clear of all encumbra	nces except special assessments, existi	ng tenancies, easements,
•	is to be on or before			Possession will be at closing.
water quality, seepage			n of the property prior to purchase for co of lead based paint, and any and all stru	
representations, agre	ements, or understanding not set for		entire agreement and neither party has re arty hereto. This contract shall control wi tion.	
			ncies, public roads and matters that a su TOTAL ACREAGE, TILLABLE ACREAGE	
12: Any other condition	ons:			
13. Steffes Group, Inc	s. stipulates they represent the SELI	ER in this transaction.		
Buyer:			Seller:	
Steffes Group, Inc.			Seller's Printed Name & Address:	



Land Auction

Hanson County, SD









SteffesGroup.com